

ASSESSMENT OF AIRBORNE NOISE EFFECTS

SAND EXTRACTION-AUCKLAND OFFSHORE EXTRACTION AREA MANGAWHAI - PAKIRI EMBAYMENT

PREPARED FOR

Kaipara Ltd

DATE

25 February 2020



Assessment of noise effects prepared by Styles Group for Kaipara Ltd.

REVISION HISTORY

Rev:	Date:	Comment:	Version:	Prepared by:
1	25/02/20		Final Draft	Jon Styles, MASNZ Director and Principal Styles Group
2	25/02/20		Final	Jon Styles, MASNZ Director and Principal Styles Group

COPYRIGHT

All material in this document including, without limitation, text, images, graphics, layout, intellectual property and any other information (collectively 'content') is subject to copyright and other proprietary rights, including but not limited to, the Copyright Act 1994 (New Zealand) and international copyrights, trademarks or other intellectual property rights and laws. Unless otherwise stated, the content in this document is owned by Styles Group. The content of this document may not be copied in whole or in part without the permission of Styles Group.



Table of contents

Exec	cutive	summa	ary	1
1.0	Intro	duction		2
2.0	The	propose	ed sand extraction	2
3.0	Zoni	ng of Ex	traction Area and adjacent land	3
4.0	Reg	ulatory f	ramework	5
	4.1	Aucklan	d Unitary Plan	6
		4.1.1	Noise received in the Coastal Transition and Open Space Conserva Zones	ation 6
		4.1.2	Noise limits received in the Rural- Coastal Zone	6
	4.2	Summar	ry of noise limits	7
	4.3	New Zea	aland acoustics standards	8
		4.3.1	NZS6802:2008 Special audible characteristics	8
		4.3.2	NZS6802:2008 Duration adjustment	8
	4.4	Resourc	e Management Act	9
5.0	Nois	e mode	lling and predictions	9
	5.1	TSHD v	essel	9
	5.2	TSHD n	oise measurements	10
	5.3	Te Arai/	Pakiri beach ambient noise measurements	10
	5.4 Noise model parameters		odel parameters	12
		5.4.1	Input parameters	12
		5.4.2	Noise rating level calculation adjustments	13
		5.4.3	Meteorological conditions	13
	5.5	Noise ra	ating level contours	14
6.0	Asse	essment	of effects	14
	6.1	Noise ef	ffects on users of the beach	15
	6.2	Noise ef	ffects on the OSCZ	16
	6.3	Noise ef	fects on receivers within the RCZ	16
7.0	Con	clusion		17
App	benc	lices		

Appendix A	Glossary of terms
Appendix B	Noise rating level contours
Appendix C	Ambient noise measurement data



Executive summary

Styles Group has assessed the airborne noise effects of proposed sand extraction in the Auckland Offshore Extraction Area, located in the Mangawhai - Pakiri embayment. This report has been prepared to accompany the resource consent application and Assessment of Environmental Effects for the proposal.

To accurately predict the dredging noise levels that will be received at the coastal interface and the adjacent zones, Styles Group have prepared a computer noise model of the dredging operations, calibrated using noise measurements of the newly commissioned vessel- the *William Fraser*. The noise level predictions show that in the most favourable conditions for the propagation of noise towards the beach, the dredging noise levels will be less than 28dB L_{Aeq} .

To understand the predicted dredging noise levels in the context of the Pakiri/ Te Arai beach environment, Styles Group also undertook a series of ambient noise measurements at the coastal interface. These measurements show that the noise levels of the beach environment are generally elevated due primarily to wave action, and in most conditions, the ambient noise level in the coastal environment will be well over 50dB L_{Aeq} . When very calm, the ambient noise level can drop to close to 30dB $L_{Aeq(1sec)}$. As the ambient noise levels will rarely be lower than the predicted dredging noise levels, the dredging noise will be unnoticeable in most conditions.

The noise from the proposed dredging will comply with the relevant Auckland Unitary Plan noise limits by a significant margin, including at night when the noise limits applying at any notional boundary in the Rural - Coastal Zone is 40dB L_{Aeq} . The noise level at any existing or future notional boundary is likely to be less than 15dB L_{Aeq} .

With reference to the ambient noise measurements, and the timing, occurrence and duration of the low dredging noise levels that will be experienced on land, the noise emissions from the proposal can be considered to be reasonable in terms of section 16 of the Resource Management Act. We do not consider that any specific noise mitigation measures are required.



1.0 Introduction

Kaipara Ltd (Kaipara) have engaged Styles Group to predict and assess the noise effects arising from sand extraction activities within the Auckland Offshore Extraction Area in the Mangawhai - Pakiri embayment. This report sets out an assessment of the proposal from an acoustics perspective, including:

- i. Noise level predictions at the adjacent zones prepared using Brüel & Kjær Predictor computer noise modelling software;
- An assessment of the noise in accordance with the Auckland Unitary Plan (AUP), section 16 of the Resource Management Act (the Act) and the relevant New Zealand acoustics standards.

This report sets out the potential airborne noise effects arising from the activity. Our underwater noise report assesses the underwater noise effects.

This report should be read in conjunction with the application site plans and the Assessment of Environmental Effects (AEE). A glossary of acoustical terms used within this document is attached as Appendix A.

2.0 The proposed sand extraction

Kaipara seek resource consent to authorise the extraction of up to 2,000,000m³ of sand over a 20 year consent term (restricted to no more than 150,000m³ of sand per 12 month period) from the Auckland Offshore Extraction Area (the Extraction Area), located in the Mangawhai - Pakiri embayment.

Figure 1 displays the boundaries of the Extraction Area. The southern boundary is located 3.8km north of Leigh and the northern boundary is defined by the territorial boundary between Auckland and Northland in Mangawhai. The landward (western) side of the Extraction Area is between 1.2 and 2km from the shore, and follows the 25m isobaths. The Extraction Area covers an area of approximately 44 km².

Kaipara propose to undertake sand extraction by trailing-suction hopper dredging (TSHD) using a new purpose built TSHD vessel, the *William Fraser*. TSHD involves the suction of sand slurry from the seabed using a trailing suction head. As the suction head trails over the seabed of the extraction area, the sand slurry is pumped onto the vessel and passed through sand screens once onboard. Following screening, the sand is deposited in the onboard hopper where sand settles, and water passes back into the CMA. The vessel then transports the dewatered sand to the depot at the Ports of Auckland.



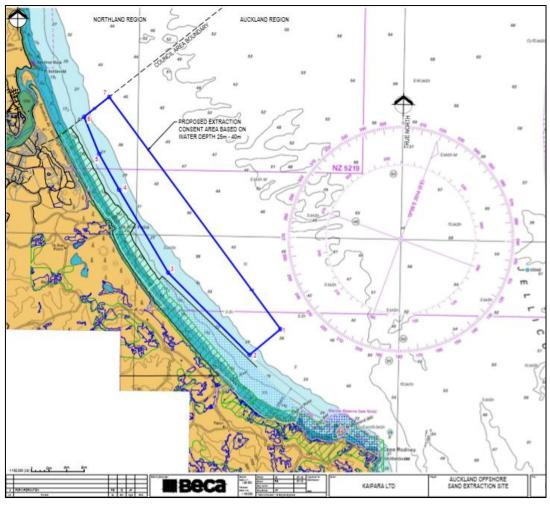


Figure 1 Auckland Offshore Sand Extraction Area Source: Beca

3.0 Zoning of Extraction Area and adjacent land

Figure 2 displays the zoning of the Extraction Area and the adjacent land under the AUP. The Extraction Area (within the coastal marine area) is located within the General Coastal Marine Zone (GCMZ). The zoning applying to land above the coastline varies along the extent of the Extraction Area. In some parts, the Coastal Transition Zone¹ (CTZ) occupies the narrow margin above mean high water springs; however in other areas (such as the land east of Rahuikiri Road in Pakiri) the Rural Coastal Zone (RCZ) directly abuts the beach.

¹ Chapter F8 of the AUP states "this zone applies to land above mean high water springs that was typically unzoned in previous district plans. The zone is administrative and has been introduced to account for improvements in the quality of information on the location of the line of mean high water springs."



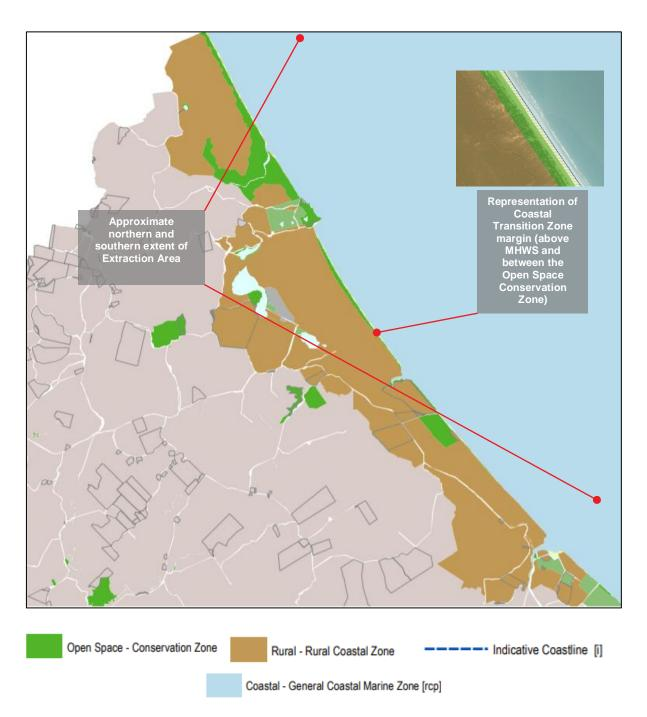


Figure 2 AUP Zoning of Extraction Area and adjacent land (Source: Auckland Council Geomaps)

As displayed in Figure 2, the Open Space - Conservation Zone (OSCZ) applies to several parts of the back-dune area, and includes areas of production forestry.

The RCZ is the closest zone to the Extraction Area where a residential dwelling is permitted under the AUP zone standards (one dwelling per site). As above, the proximity of the RCZ to the coastline varies along the corresponding extent of the Extraction Area. The closest sites to the Extraction Area that are occupied by residential dwellings (receivers) are located in the coastal settlement of Pakiri, where several dwellings are located at the opening of the Pakiri



Stream. Heading north along Pakiri and Te Arai beach, existing residential dwellings (or vacant lots on which a residential dwelling may be established) are typically separated from the coastline by a distance of at least 150-160m. To the northern extent of the Extraction Area, the recent development of a golf course on Tara Iti Drive, and residential subdivision around Tara Iti Drive will enable further residential receivers in the RCZ, however these lots are typically separated from the coastline by at least 120-200m.

Figure 3 provides an aerial perspective of the adjacent land to the Extraction Area. This extent of coastline is generally characterised by the beach, coastal dune environment, areas of production forestry and sporadic settlement patterns. There is currently a very low level of built development along this coastline.




Figure 3 Adjacent land to Extraction Area (Pakiri- Te Arai) Source: Google map data

4.0 Regulatory framework

This section sets out the framework for the management of noise effects under the AUP, relevant New Zealand acoustics standards for the measurement and assessment of noise, and the Act.



4.1 Auckland Unitary Plan

The AUP combines the Regional Coastal Plan and District Plans into a single combined plan. Activities within the Extraction Area (located in the GCMZ) are regulated by the Regional Coastal Plan (Chapter F of the AUP). To determine the relevant noise limits for activities in the GCMZ and received in other zones (i.e. on land) Standard F2.21.1.1 of the AUP states:

F2.21.1.1. Noise and vibration

- (1) Interface with other zones:
- (a) activities in the coastal marine area must not exceed the relevant levels specified E25 Noise and vibration.

Essentially, there are no noise limits for (airborne) noise generated and received within the GCMZ under the AUP. However, Chapter E25 of the AUP provides the following interface controls for noise generated in the CCMZ and received in other land based zones.

4.1.1 Noise received in the Coastal Transition and Open Space Conservation Zones

The zoning map provided in Figure 2 identifies the zones most exposed to noise from dredging within the Extraction Area.

Standard F8.2(b) of the AUP requires that where the CTZ is adjacent to an open space zone, the rules of that open space zone will apply.

There is no specific rule for noise generated in the GCMZ and received within the CTZ or OSCZ. However, the "catch-all" interface Rule E25.6.22 states:

E25.6.22. All other zone interfaces

(1) Except as provided for in Standards E25.6.14 to E25.6.21 above, where noise generated by any activity on a site in one zone is received by any activity on a site in a different zone, the activity generating the noise must comply with the <u>noise</u> limits and standards of the zone at the receiving site.

Table E25.6.18.1 prescribes noise limits for any activity in the OSCZ when measured within the boundary of a site in the residential zone/ notional boundary of a site in a Rural Zone. Essentially, E25 provides noise limits for activities undertaken within the OSCZ, however there are no specific noise limits for noise *received* within the CTZ or OSCZ.

4.1.2 Noise limits received in the Rural- Coastal Zone

The zoning map provided in Figure 2 demonstrates that the distance from the RCZ to the coastline varies along the extent of the Extraction Area. In some parts, the RCZ directly abuts the coast. E25.6.14 *Noise levels at the coastal interface* requires that the dredging noise levels (received at the notional boundary of any dwelling) must comply with a noise limit of 50dB L_{Aeq} Monday to Saturday from 7am – 10pm and Sunday between 9am- 6pm, and 40dB $L_{Aeq}/$ 75 dB L_{AFmax} at all other times.



Sites within the RCZ containing a residential dwelling, or vacant lots on which a residential dwelling can be established, are typically separated from the beach by at least 150m. The separation distance between the Extraction Area and receivers within the RCZ means that compliance with the noise limits of Rule E25.6.14 will be achieved by a significant margin. We have undertaken noise level predictions to demonstrate this and to confirm compliance.

The relevant noise limits for noise received within the RCZ are reproduced below:

E25.6.14. Noise levels at the coastal interface [rcp/dp]

(1) The noise (rating) level generated by any activity in the coastal marine area or on a lake or river must not exceed the levels in Table E25.6.14.1 Noise levels at the coastal interface when measured within the boundary of a site in a residential zone or **notional boundary of any site** in the Rural – Rural Production Zone, Rural – Mixed Rural Zone, **Rural – Rural Coastal Zone**; Rural – Rural Conservation Zone, Rural – Countryside Living Zone, Rural – Waitākere Foothills Zone and Rural – Waitākere Ranges Zone.

Time	Noise level
7am-10pm	50dB L _{Aeq}
	40dB L _{Aeq}
10pm-7am	75dB L _{AFmax}

Table E25.6.14.1 Noise levels at the coastal interface

4.2 Summary of noise limits

In summary, the AUP does not prescribe noise limits for noise that is generated within the GCMZ and received within the CTZ or OSCZ.

The AUP prescribes a daytime noise limit of 50dB L_{Aeq} and a night time noise limit of 40dB L_{Aeq} and 75dB L_{AFmax} for noise generated within the GCMZ and received at a notional boundary within the RCZ.

Policy E25.3(8) of the AUP requires activities to be protected from unreasonable levels of noise emitted from the coastal marine area.

Notwithstanding the absence of noise limits within the CTZ and OSCZ, we have undertaken an assessment of the potential noise effects within the CTZ and OSCZ and on-land based users of the beach environment. Our assessment of effects considers the relevant assessment criteria under E25.8.2. These assessment criteria include:

The extent to which the noise generated by the activity:

- i. will occur at times when disturbance to sleep can be avoided or minimised; and
- ii. will be compatible with activities occurring or allowed to occur in the surrounding area; and
- iii. will be limited in duration, or frequency or by hours of operation; and



- iv. will exceed the existing background noise and vibration levels in that environment and the reasonableness of the cumulative levels; and
- v. can be carried out during daylight hours.

4.3 New Zealand acoustics standards

Rule E25.6.1(1) *General Standards* of the AUP requires that noise levels are measured and assessed in accordance with the New Zealand Standard NZS 6801:2008 *Acoustics-Measurement of environmental sound* and the New Zealand Standard NZS 6802:2008 *Acoustics - Environmental noise* except where more specific requirements apply.

Where an adjustment is applied to any noise containing special audible characteristics in terms of Appendix B4 Special Audible Characteristics in New Zealand Standard NZS 6802:2008, Rule E25.6.1(2) stipulates that an adjustment noise may apply to the A weighted level, but an adjustment must not be applied to any level measured in the 63Hz and 125Hz octave bands.

All measurement and assessment of noise has been undertaken in accordance with the requirements of NZS 6801:2008 and NZS 6802:2008. Further discussion on the application of NZS 6802:2008 to this assessment is set out below.

4.3.1 NZS6802:2008 Special audible characteristics

Section 6.3 of NZS 6802:2008 states that where the sound being assessed has a distinctive character which may affect its subjective acceptability (for example it is noticeably impulsive or tonal), the representative sound level shall be adjusted to take this into account (in accordance with Appendix B4 of the Standard).

It is our opinion that an adjustment for special audible characteristics is not required for the activity. This is based on our noise measurements of the William Fraser, and also based on the fact that the noise levels on the beach and further inland will be barely audible, if at all, meaning that any possible special audible character would not be audible.

4.3.2 NZS6802:2008 Duration adjustment

Section 6.4 of NZS 6802:2008 states that if a sound is not present all of the time it is likely to create lesser annoyance than the same sound if it were continuously present. The Standard recommends that an adjustment of up to 5 dB shall be applied to the representative sound level to take this into account. The more the sound under investigation is present, the less the duration adjustment value is. If a sound is continuous then no duration adjustment is warranted.

Because of the importance of protecting sleep, no adjustment is allowed during a prescribed time frame defined in a consent condition, rule or national environmental standard as night-time.

The activity will involve the use of a dredging vessel operating in the Extraction Area generally during the night, but sometimes during the day. Given that the dredging may be



undertaken at night when sleep disturbance is a potential concern, no duration adjustment has been made to the predicted noise levels.

4.4 Resource Management Act

The overarching requirement is to comply with the duties under Section 16 (1) of the Act, which states:

Every occupier of land (including any premises and any costal marine area), and every person carrying out an activity in, on, or under a water body or the coastal marine area, shall adopt the best practicable option to ensure that the emission of noise from that land or water does not exceed a reasonable level.

5.0 Noise modelling and predictions

To accurately understand the spatial propagation of dredging noise levels across the coastal marine area and received on land, Styles Group has undertaken a combination of noise measurements and predictions using Brüel & Kjær Predictor noise modelling software. The Brüel & Kjær Predictor software is globally recognised and has been successfully implemented on a large number of projects throughout New Zealand.

The software enables the accurate prediction of noise levels based on the International Standard ISO 9613-1 across large areas of land, at multiple receivers and under a wide range of meteorological and operational conditions. The computer noise models are three-dimensional and take into account the topography, the physical attributes of the sound sources and receivers and many other physical factors. The noise level predictions assume meteorological conditions that slightly enhance propagation in all directions in accordance with NZS 6802:2008. Noise level predictions have also been prepared for the common north-east wind direction that will produce the highest noise levels on land (due to enhanced propagation towards the shore).

This section sets out the information that has been integrated into the project noise model, including the noise sources, cadastral data, model input parameters and any calculation adjustments applied to the predicted noise levels in accordance with the relevant New Zealand acoustics standards.

5.1 TSHD vessel

The operation of the TSHD vessel represents the primary noise source associated with the dredging operation. The recently commissioned purpose-built trailing suction dredge, the *William Fraser* shown in Figure 4 will be used to undertake the dredging.





Figure 4 TSHD vessel- the William Fraser (2019)

5.2 TSHD noise measurements

To derive a sound power (source) level for use in the noise model, Styles Group obtained noise measurements of the recently commissioned TSHD vessel, the William Fraser in November 2019.

The noise measurements were performed on the morning of the 29 November 2019, in calm conditions with low wind speeds. The noise level measurements were undertaken from above the bow of another vessel using a Bruel and Kjaer 2250 sound level meter. The frequency spectrum and noise levels, logged in 1 second intervals, were recorded simultaneously with a high quality sound recording of the pass-by, for later analysis.

The test procedure involved the measurement vessel being stationary, as the William Fraser passed by the bow at a distance of approximately 20m from the sound level meter. The William Fraser dredge equipment was operating, the draghead was in the water and all systems were operational. Several pass-bys were undertaken with noise levels measured from the port and starboard side of the vessel.

5.3 Te Arai/ Pakiri beach ambient noise measurements

To identify the ambient noise levels at the Te Arai and Pakiri Beach coastal interface, Styles Group undertook a series of noise measurements. These measurements have been used to identify and assess the potential audibility of the dredging noise along the beach environment.

The noise measurements were performed in a variety of meteorological and swell conditions to provide an accurate and comprehensive description of the noise environment in the area in the weather conditions commonly found on the beach.

The noise level measurement position in each case was near the top of the dunes or grass above the beach, at the border of the coastal environment and the hinterland. All noise measurements were attended, and were performed with Bruel & Kjaer 2250 or 2270 sound level meters on tripods and with wind screens used. All noise measurements were



performed in accordance with NZS6801:2008. Although some measurements were undertaken in wind speeds slightly exceeding 5m/s measured in the open, care was taken to ensure that the microphone was well protected from the higher wind speeds and our careful review of the data confirms that the wind gusts did not affect the measured levels.

The measurements undertaken on 22 May 2019 included four planes passing overhead. The effect of these aircraft pass-bys on the noise level is obvious when observing the $L_{Aeq(1sec)}$ data. The effects of the aircraft have been removed from the $L_{Aeq(15min)}$ and L_{A90} levels that are presented on the relevant results.

In every case, the noise levels in the environment were controlled by waves on the shore (aside from the four overhead aircraft in one sample). The coastal environment comprises relatively open coastline where waves break on the shore more-or-less constantly.

The meteorological and swell conditions for each of the measurements are displayed in Table 2.

Date	Wind Direction	Wind Speed	Mean Swell Height
3 May 2019	ENE (on shore)	1.9 m/s to 2.9 m/s	0.7 m
3 May 2019	ENE (on shore)	2.5 m/s to 2.9 m/s	0.7 m
3 May 2019	ENE (on shore)	Nil (wind dropped)	0.7 m
7 May 2019	E (on shore)	4.1 m/s to 5.4 m/s	0.8 m
7 May 2019	E (on shore)	3.3 m/s to 5 m/s	0.8 m
7 May 2019	E (on shore)	3.1 m/s to 4.5 m/s	0.8 m
22 May 2019	n/a	Nil	0.5 m
22 May 2019	n/a	Nil	0.5 m
22 May 2019	n/a	Nil	0.5 m
13 June 2019	NW (off shore)	1.5 m/s to 2.9 m/s	0.8 m
13 June 2019	NW (off shore)	1.5 m/s to 3 m/s	0.8 m
11 July 2019	N (on shore)	under 1 m/s	0.5 m
11 July 2019	NW (off shore)	0.5 m/s to 1.5 m/s	0.5 m
11 July 2019	NW (off shore)	0 m/s to 0.5 m/s	0.5 m

Table 1 Wind and swell conditions during ambient noise measurements



The results of the noise level measurements are shown graphically in Appendix C. The graphs set out the noise levels in terms of:

- The L_{Aeq(15min)} levels being the energy-average of the noise levels in each 15 minute measurement period;
- The L_{A90} noise level being the 'background' noise level that is equalled or exceeded 90% of the time. This level is characteristic of the quieter periods between waves breaking on the shore; and
- 3) The L_{Aeq(1sec)} levels being the short term noise level recorded in 1-second time intervals. This shows the actual variations in noise level for the full measurement durations, including the lowest L_{Aeq} levels measured during the period.

The ambient measurements show that the noise levels in the area fluctuate considerably depending on wind and swell conditions.

In the calmest of the conditions measured, the $L_{Aeq(15min)}$ levels are typically around 50dB, with background L_{A90} levels typically between 40dB and 45dB. The lowest $L_{Aeq(1sec)}$ levels are between 30dB and 35dB. By our observations, the lowest noise levels are observed over very short periods of time (1-2 seconds) when there is a lull between the breaking waves.

On days when the wind is blowing on shore, the $L_{Aeq(15min)}$ noise levels are typically as high as 65dB, with background L_{A90} levels generally around 60dB. The $L_{Aeq(1sec)}$ noise level typically stays above 60dB on the windy days. The breaking waves are constant along the beach and there are no 'lulls' or quiet periods.

5.4 Noise model parameters

This section sets out the input parameters used, adjustments made and meteorological conditions assumed for our noise modelling.

5.4.1 Input parameters

Noise predictions have been calculated based on the International Standard ISO 9613-1/2 Attenuation of sound during propagation outdoors. Terrain contours, building footprints and parcel boundaries were imported from the Auckland Unitary Plan Geomaps service. The topographical contours encompass the entire site and a large area of the surrounding land. We have ensured the integrity of the noise model by careful scrutiny of the final threedimensional model.



The input parameters for the noise model are displayed in Table 2.

Parameters/calculation settings	Details	
Software	Brüel & Kjær Predictor	
Calculation method	ISO 9613.1/2	
Meteorological parameters	Single value, C0 = 0 (downwind in all directions away from the source) and north east winds	
Ground attenuation over land	General method, ground factor: 1 (sand / scrub / forestry)	
Ground attenuation over water	General method, ground factor: 0 (flat water)	
Air temperature	293.15K	
Atmospheric pressure	101.33kPa	
Air humidity	60%	
Calculation contour height	1.5m above ground	
Vessel speed	2 knots (3.7 km/hr)	

Table 2 Predictor noise model input parameters

5.4.2 Noise rating level calculation adjustments

The noise level predictions do not include any adjustment for duration or special audible character. The low noise levels predicted mean that any tonal character present close to the vessel will be indistinguishable on the shore, relative to the ambient noise levels that have been measured, even on the calmest days.

5.4.3 Meteorological conditions

We have prepared noise level predictions for the ISO standard 'slightly positive' meteorological conditions where the wind is assumed to be blowing downwind in all directions away from the vessel, and the "worst case" scenario where the wind is blowing onshore (north east) to illustrate the change in noise level propagation in real world conditions that would frequently occur in this location.



5.5 Noise rating level contours

The predicted noise level contours are provided in Appendix B for the meteorological conditions that we have predicted for. The contours illustrate the spatial extent of the noise propagation across the surrounding marine area and coastal environment.

The noise level contours demonstrate that the dredging noise levels experienced on the beach will be in the range of approximately 15-28dB L_{Aeq} depending on the dredging location, wind direction and wind strength. More specifically:

- During meteorological conditions that enhance propagation slightly in all directions according to ISO9613, the noise level on the beach is predicted to be approximately 28dB L_{Aeq} when dredging is undertaken on the western (inner track), and approximately 15dB L_{Aeq} when dredging is undertaken on the eastern (outer track);
- 2) When dredging is on the inner track, and the wind direction is north east (on shore) at speeds between 1-3m/s, the noise levels on the beach are predicted to be approximately 25-30dB L_{Aeq} ; and
- 3) The noise levels on the west side of the dunes and into the hinterland to the west will be below 25dB in all cases and below 15dB in most meteorological conditions.

6.0 Assessment of effects

The AUP does not prescribe noise limits for noise generated within the GCMZ and received on the Pakiri / Te Arai beach up to MHWS or the CTZ (which separates the GCMZ from the OSCZ further inland).

Notwithstanding, we have undertaken an assessment of noise effects in accordance with the relevant assessment criteria of E25.8 of the AUP, to determine the actual and potential noise effects on land based users of the Pakiri/ Te Arai coastal interface, including (but not limited to) recreational beach users, walkers, land based anglers and horse riders. A golf course (Tara Iti) has recently been established in the OSCZ adjacent to the northern part of the Extraction Area.

The RCZ represents the closest zone in which residential dwellings (one per lot) may be established under the AUP zone standards.

An assessment of the noise levels and the potential effects on adjacent receivers to the Extraction Area are set out in the following sections. E25.8 of the AUP provides the following assessment criteria for the assessment of noise effects:

- The effects on adjacent land uses particularly activities sensitive to noise;
- Measures to avoid, remedy or mitigate the adverse effects of noise;
- The extent to which the noise generated by the activity:



- (i) will occur at times when disturbance to sleep can be avoided or minimised; and
- (ii) will be compatible with activities occurring or allowed to occur in the surrounding area; and
- (iii) will be limited in duration, or frequency or by hours of operation; and
- (iv) will exceed the existing background noise and vibration levels in that environment and the reasonableness of the cumulative levels; and
- (v) can be carried out during daylight hours.
- Whether the measures to minimise the noise or vibration generated by the activity represent the best practicable option.

As a general comment, the dredging noise levels and the associated degree of effects on all landward activities is so low that a detailed assessment against of all these criteria is not required.

6.1 Noise effects on users of the beach

The beach adjacent to the Extraction Area will receive the highest levels of noise from the dredging. The predicted dredging noise levels range from approximately 15dB to 28dB depending on where the dredging is taking place and the wind direction.

When the wind speeds are zero or close to zero, the ambient noise levels on the beach are at their lowest, but the low wind speed will not strongly enhance the propagation of dredging noise towards the shore (as shown in our 'worst-case' noise modelling). In these conditions, the predicted noise levels on the beach are approximately 20-25dB L_{Aeq}.

Our ambient noise measurements show that even during lulls in the noise of waves breaking on the shore, the ambient noise level does not drop below 30dB even for very short periods of 1 second. However, we consider it possible that in the very calmest of conditions, the noise of dredging may be audible when swell heights are close to nil and wind speeds are also nil. We expect such conditions to be rare, particularly during the day.

The predicted noise levels are at their highest when the wind direction is on-shore and at speeds of 1-3m/s. In these conditions, the ambient noise levels are higher than in flat calm conditions. With reference to Appendix C, the ambient noise levels in these conditions are typically greater than 62-63dB L_{Aeq} and the lowest levels reach around 60dB $L_{Aeq(1sec)}$. In these conditions, the noise of dredging will be inaudible.

When the wind direction is off-shore, the noise level on the beach is predicted to be 20dB L_{Aeq} or less. The noise of dredging is likely to be inaudible in these conditions.

The noise of dredging is likely to be barely audible even in meteorological conditions that enhance propagation towards the beach, and when the swell is very low.



Furthermore, dredging activities are likely to be carried out during the night and into the early hours of the morning. At this time of day there is likely to be few or no people on the beach to experience the noise levels.

6.2 Noise effects on the OSCZ

At distances further inland from the beach and dunes, the noise levels are predicted to be less than 20-25dB L_{Aeq} in all meteorological conditions.

We consider that the noise of dredging is unlikely to be audible in the OSCZ at any time.

6.3 Noise effects on receivers within the RCZ

With reference to the zoning map in Figure 2, the proximity of the RCZ to the shore varies along the extent of the Extraction Area. The closest land located within the RCZ is located at the southern extent of the Extraction Area (in the vicinity of the Pakiri coastal settlement). A recent Te Arai subdivision has also established lots on which future residential dwellings will be established along Tara Iti Drive (the boundary of these lots are between 120-200m from the CTZ).

The AUP prescribes a daytime noise limit of 50dB L_{Aeq} and a night time noise limit of 40dB L_{Aeq} / 75dB L_{AFmax} for noise generated within the GCMZ and received at the notional boundary of residential dwellings in the RCZ.

With reference to the noise level contours provided in Appendix B, the dredging noise levels received at existing/ future dwellings within the RCZ will (at the closest receivers) will be less than 20dB. This readily complies with both the daytime and night time noise limits at all receivers within the RCZ.

With reference to the ambient noise measurements, the dredging noise is unlikely to be audible above background noise levels at the closest RCZ receivers.



7.0 Conclusion

Styles Group have prepared a computer noise model of the proposed dredging operations in the Auckland Offshore Extraction Area, calibrated using noise measurements of the newly commissioned vessel *William Fraser*. The noise level predictions show that in the most favourable conditions for the propagation of noise towards the beach, the dredging noise levels will be less than 28dB L_{Aeq} on the beach.

To understand the predicted dredging noise levels in the context of the Pakiri/ Te Arai beach environment, Styles Group also undertook a series of ambient noise measurements at the coastal interface. The ambient noise measurements show that the noise levels of the beach environment will be higher than the predicted dredging noise levels, even in the calmest of conditions. In most conditions, the ambient noise level in the coastal environment will be well over 50dB L_{Aeq} . When very calm, the ambient noise level can drop to close to 30dB $L_{Aeq(1sec)}$. Due to the ambient noise levels primarily attributed to wave action, the dredging noise will be unnoticeable in most conditions.

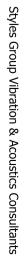
The noise from dredging will be compliant with the relevant noise limits by a significant margin, including at night when the noise limits applying at any notional boundary in the RCZ is 40dB L_{Aeq} . The noise level at any notional boundary in the RCZ is likely to be less than 15dB L_{Aeq} .

With reference to the ambient noise measurements the timing, occurrence and duration of the low noise levels that will be experienced on land, the noise emissions from the proposal can be considered to be reasonable in terms of section 16 of the Act. We do not consider that any specific noise mitigation measures are required.


Appendix A Glossary of terms

Noise	A sound which serves little or no purpose for the exposed persons and is commonly described as 'unwanted sound'. The definition of noise includes vibration under the Resource Management Act.
dB (decibel)	The basic measurement unit of sound. The logarithmic unit used to describe the ratio between the measured sound pressure level and a reference level of 20 micropascals (0 dB).
A-weighting	A frequency filter applied to the full audio range (20 Hz to 20 kHz) to approximate the response of the human ear at lower sound pressure levels.
Ambient noise	Ambient noise is the total of all noise within a given environment, comprising a composite of sounds from sources near and far.
L _{A90(t)} (dB)	The A-weighted sound level in decibels equalled or exceeded for 90% of the of the measurement interval. It is the component of the total sound that subjectively is perceived as continuously present. Used in New Zealand as the descriptor for background noise in the 2008 versions of the N.Z. Standards NZS 6801 and NZS 6802.
L _{Aeq(t)} (dB)	The A-weighted equivalent sound pressure level with the same energy content as the measured varying acoustic signal over a sample period (t). The preferred metric for sound levels that vary over time because it takes into account the total sound energy over the time period of interest.
L _{AFmax} (dB)	The maximum A-weighted sound pressure level recorded during the measurement period using a fast time-weighting response.
Noise rating level	A derived noise level used for comparison with a noise limit.
Notional boundary	A line 20 metres from any side of a residential unit or other building used for a noise sensitive activity, or the legal boundary where this is closer to such a building.
NZS 6801:2008	N.Z. Standard NZS 6801:2008 Acoustics – Measurement of environmental sound.
NZS 6802:2008	N.Z. Standard NZS 6802:2008 Acoustics – Environmental noise.
s16	Section 16 of the Act states that "every occupier of land (including any premises and any coastal marine area), and every person carrying out an activity in, on, or under a water body or the coastal marine area, shall adopt the best practicable option to ensure that the emission of noise from that land or water does not exceed a reasonable level".
ISO 9613-1/2	International Standard ISO9613-1/2 Attenuation of sound during propagation outdoors





Industrial noise - ISO 9613.1/2, [version of Te Arai - W Fraser Te Araii - Kaipara - Inner- 0 wind] , Predictor V2019.3





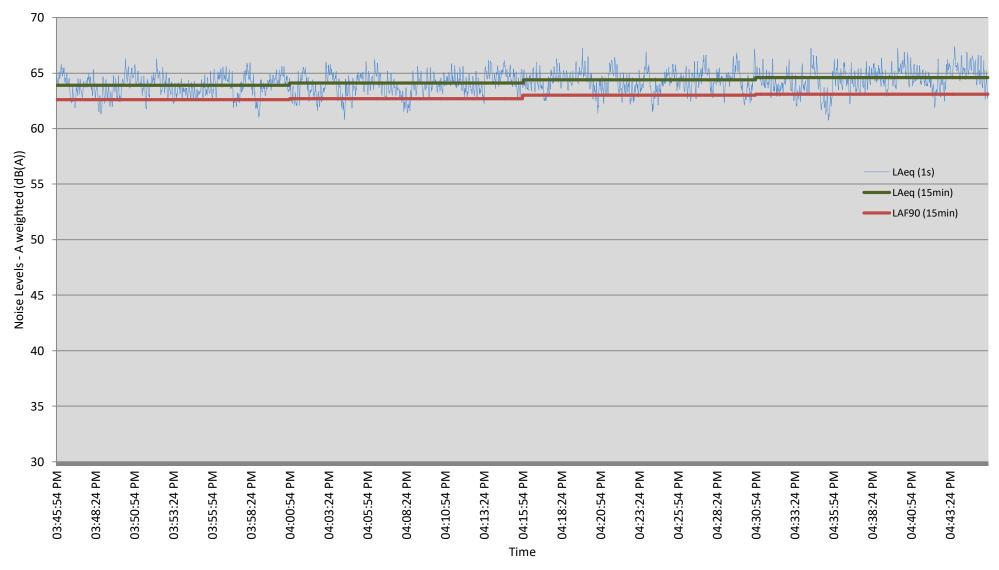
Industrial noise - ISO 9613.1/2, [version of Te Arai - W Fraser Te Araii - Kaipara - Outter- 0 wind] , Predictor V2019.3



1746000 Road traffic noise - Harmonoise, [version of Te Arai - W Fraser Te Arai - Kaipara - Wind W2S4 45deg] , Predictor V2019.3

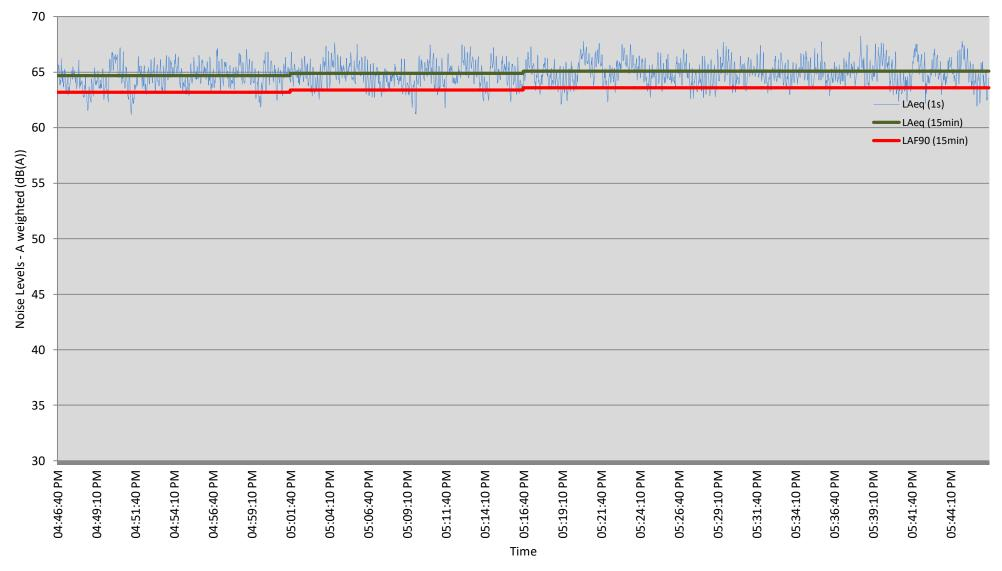


Pakiri Sand Extraction - Noise Level Measured at Position 1 - 03rd May 2019 Wind direction: East, North-East - Wind Speed: 2.5 m/s to 2.9 m/s - Swell: 0.7 m



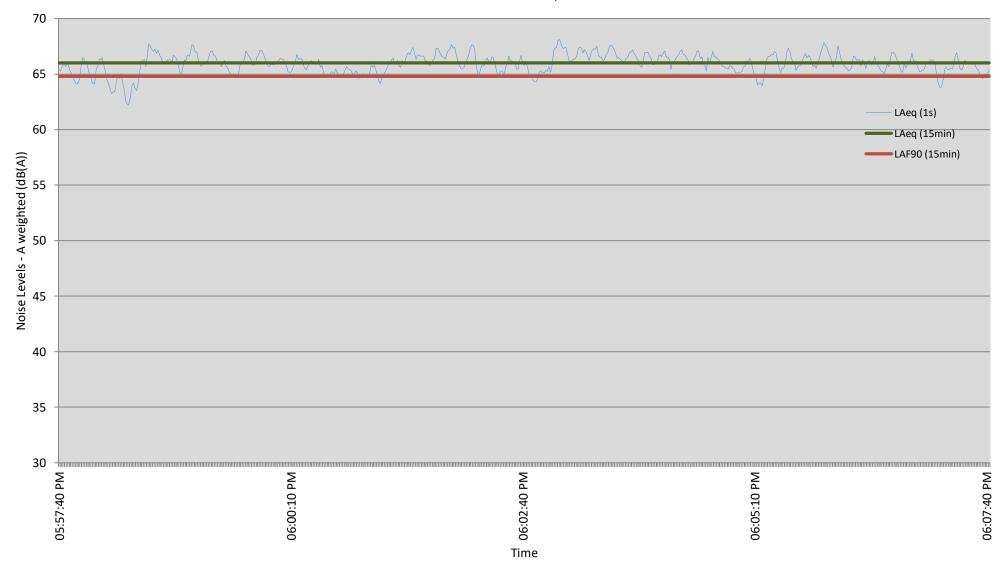


Pakiri Sand Extraction - Noise Level Measured at Position 2 - 03rd May 2019 Wind direction: East, North-East - Wind Speed: 1.9 m/s to 2.9 m/s - Swell: 0.7 m



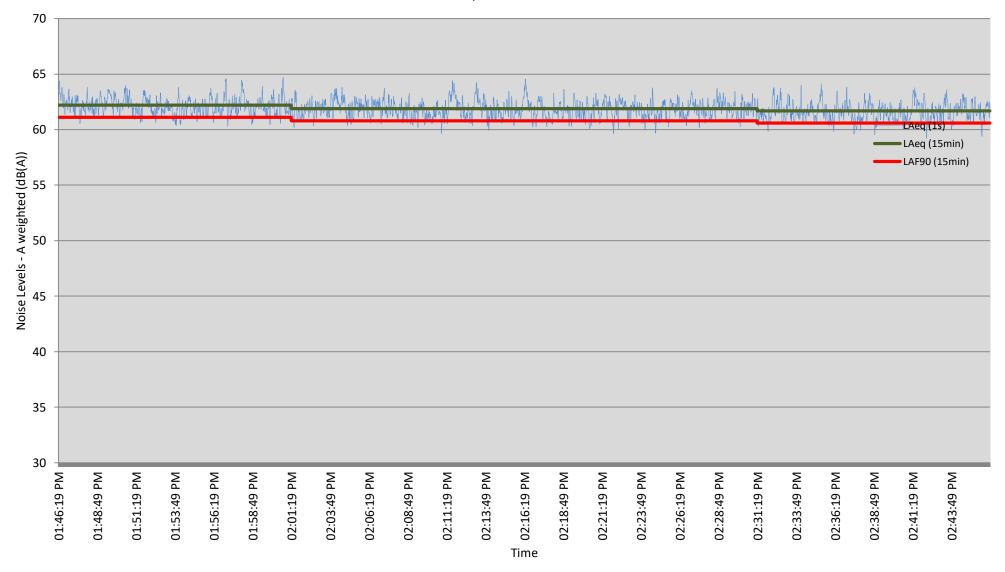


Pakiri Sand Extraction - Noise Level Measured at Position 3 - 03rd May 2019 Wind direction: East, North-East - Wind Speed: Nil - Swell: 0.7 m



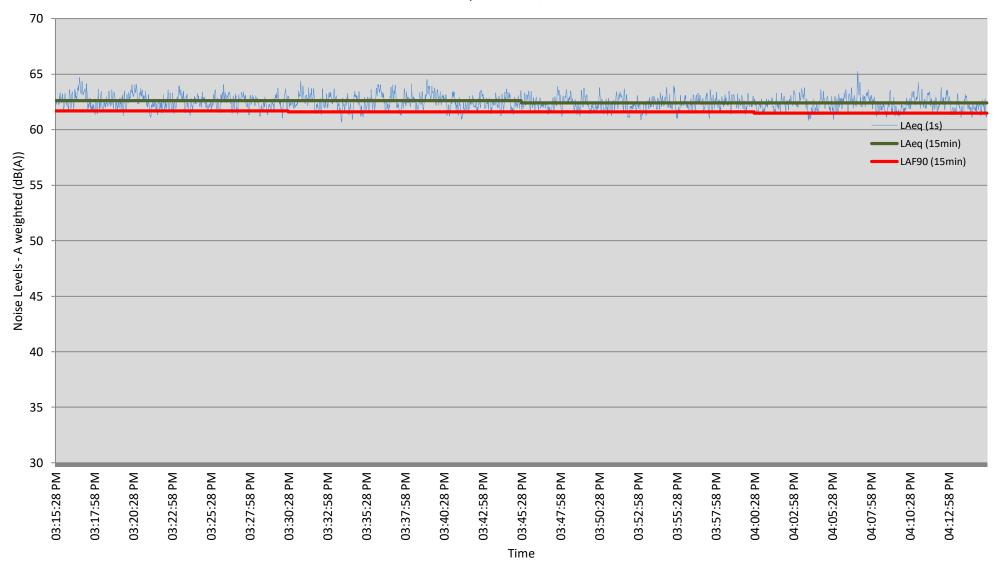


Pakiri Sand Extraction - Noise Level Measured at Position 1 - 07th May 2019 Wind direction: East - Wind Speed: 3.1 m/s to 4.5 m/s - Swell: 0.8 m

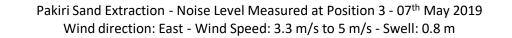


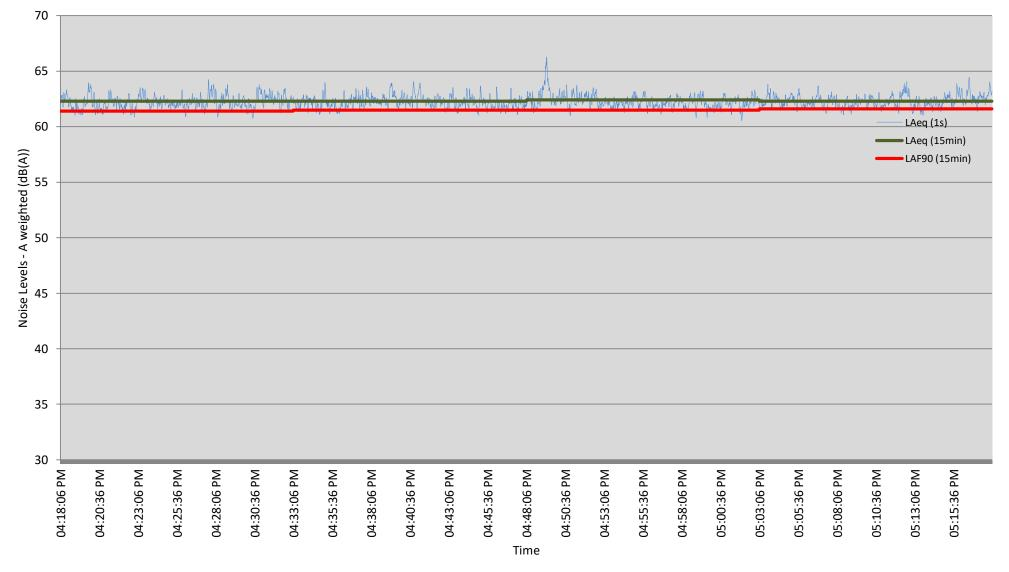


Pakiri Sand Extraction - Noise Level Measured at Position 2 - 07th May 2019 Wind direction: East - Wind Speed: 4.1 m/s to 5.4 m/s - Swell: 0.8 m

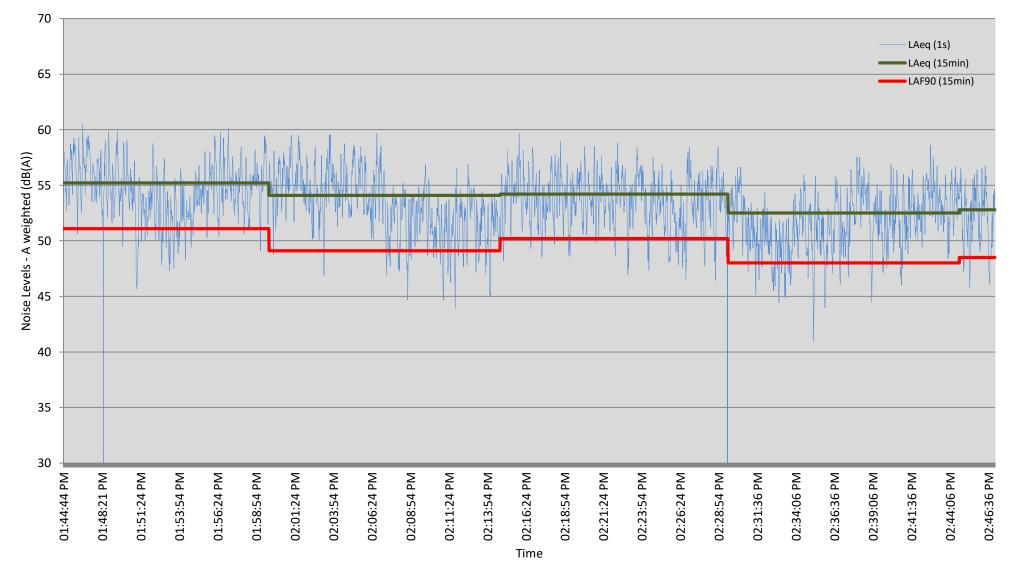






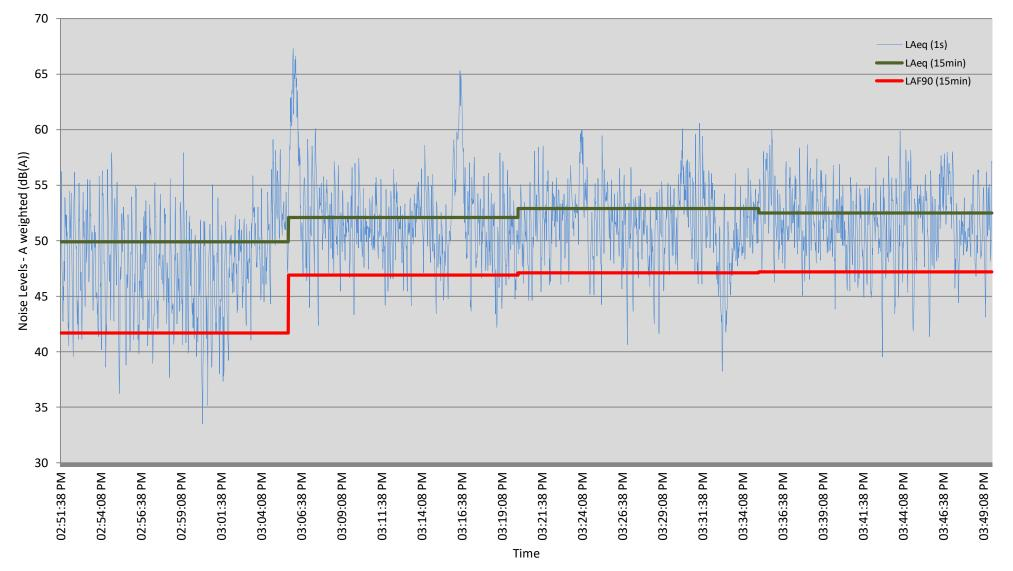






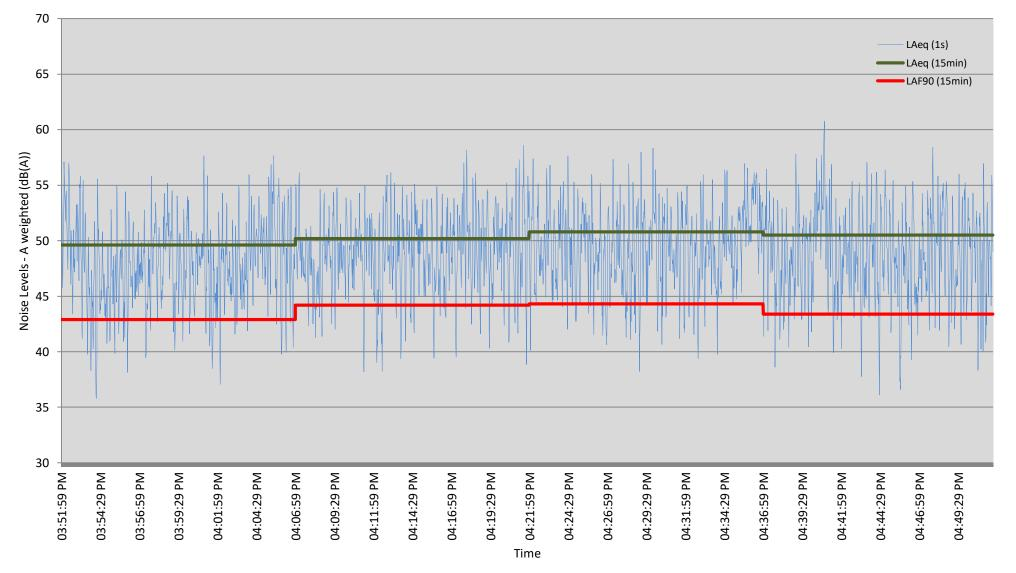
Pakiri Sand Extraction - Noise Level Measured at Position 4 - 22nd May 2019 Wind: Nil - Swell: 0.5 m





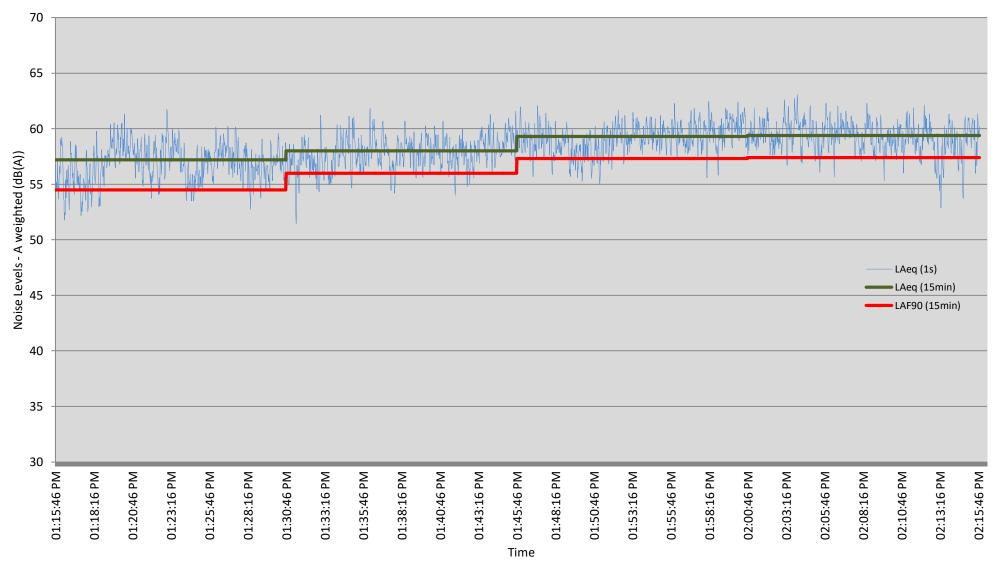
Pakiri Sand Extraction - Noise Level Measured at Position 5 - 22nd May 2019 Wind: Nil - Swell: 0.5 m





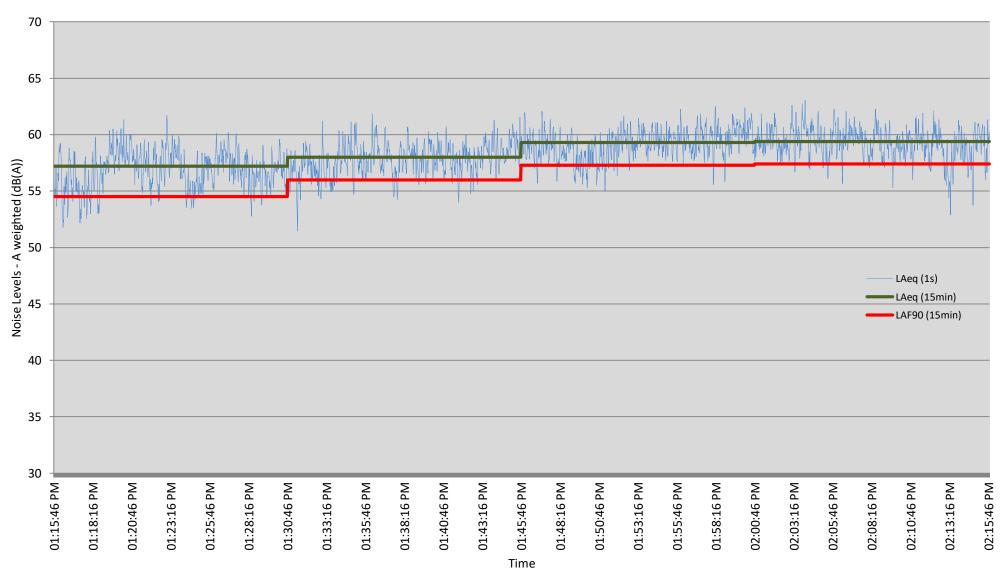
Pakiri Sand Extraction - Noise Level Measured at Position 6 - 22nd May 2019 Wind: Nil - Swell: 0.5 m





Pakiri Sand Extraction - Noise Level Measured at Position 1 - 13rd June 2019 Wind direction: North-West - Wind Speed: 1.5 m/s to 2.9 m/s - Swell: 0.8 m

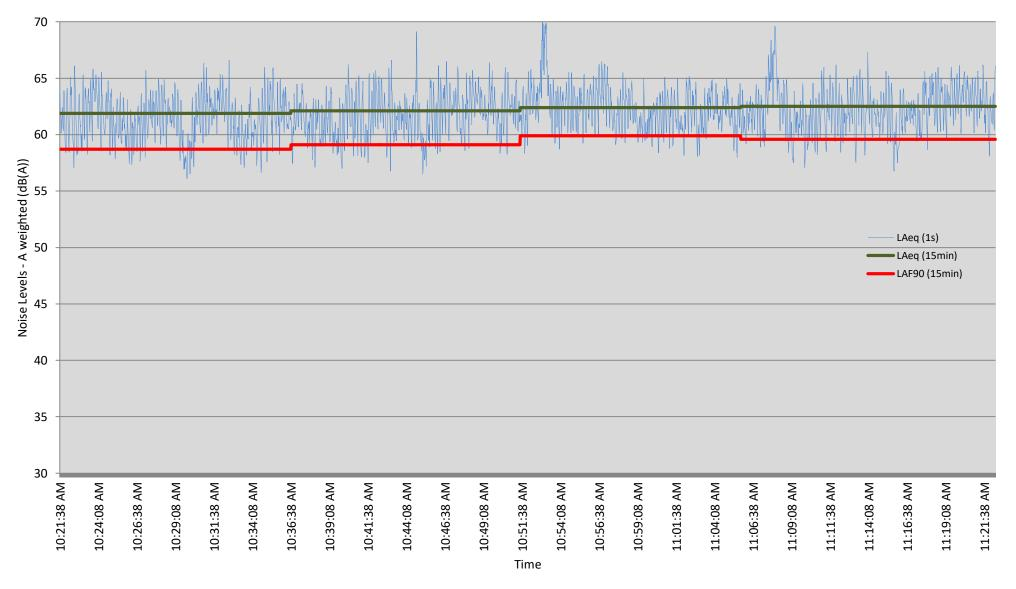




Pakiri Sand Extraction - Noise Level Measured at Position 2 - 13rd June 2019 Wind direction: North-West - Wind Speed: 1.5 m/s to 3 m/s - Swell: 0.8 m

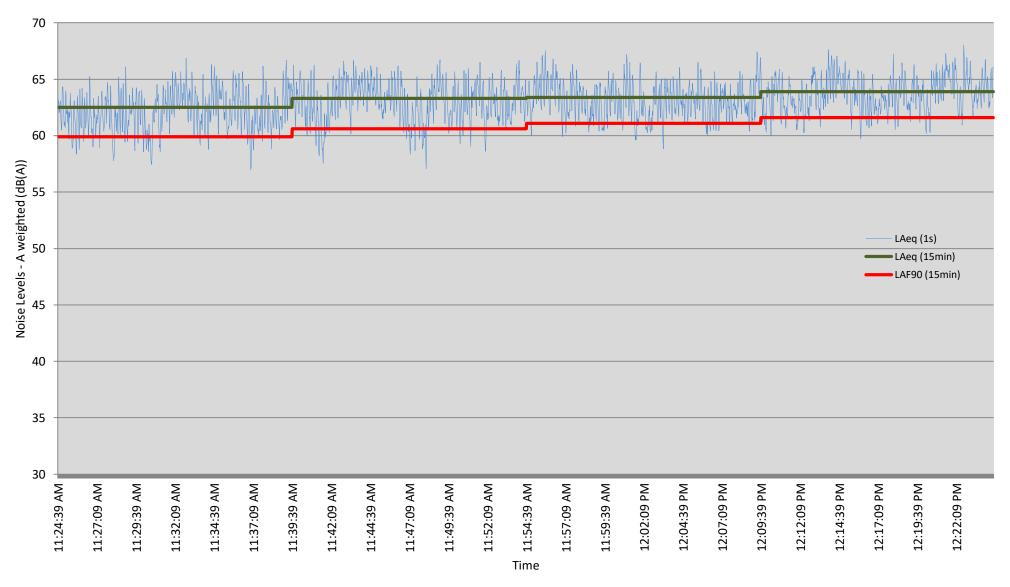


Pakiri Sand Extraction - Noise Level Measured at Position 4 - 11^{th} July 2019 Wind direction: North-West - Wind Speed: 0 m/s to 0.5 m/s - Swell: 0.5 m





Pakiri Sand Extraction - Noise Level Measured at Position 5 - 11th July 2019 Wind direction: North-West - Wind Speed: 0.5 m/s to 1.5 m/s - Swell: 0.5 m





Pakiri Sand Extraction - Noise Level Measured at Position 6 - 11th July 2019 Wind direction: North - Wind Speed: under 1 m/s - Swell: 0.5 m

